

## RARE PIVOTOL CORNER - EAST 20TH AND BURNSIDE - KERNS / BUCKMAN



Maximizing Value with Local Market Knowledge

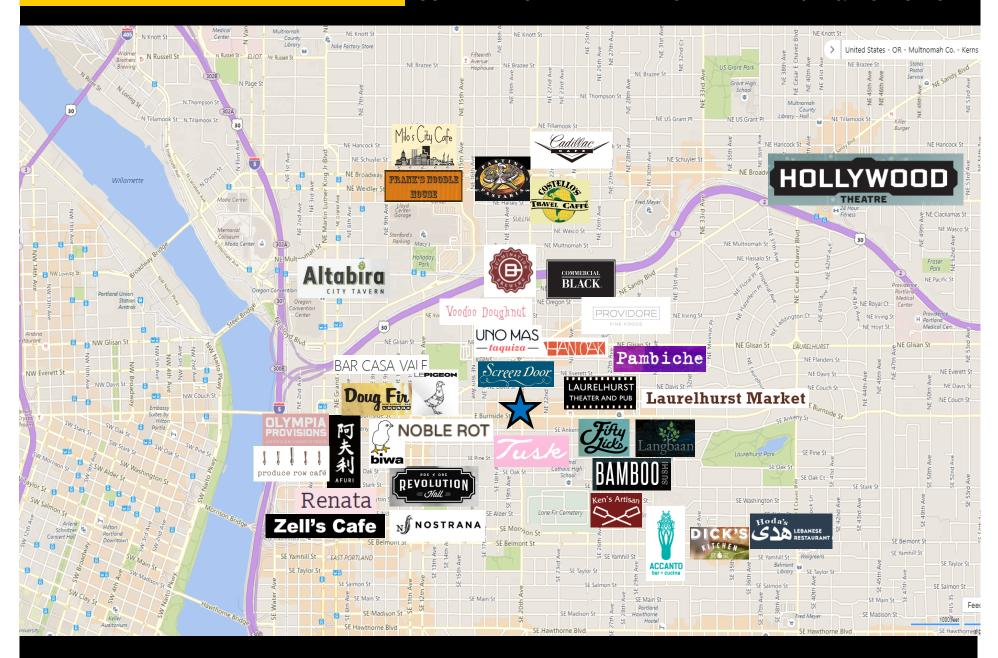
# 2001—2019 East Burnside Portland Oregon 97214

Currently Zoning: (CS) Comp Plan Zoning Change: MU2 Building SF: +/- 6,638 Land SF: +/- 9,270 Tax Lots: (2)



# **KERNS NEIGHBORHOOD**

LOCATED IN THE HEART OF PORTLANDS EASTSIDE. NO MATTER WHAT YOUR PLAN MIGHT BE. MAKE IT A STATEMENT AT 20TH & EAST BURNSIDE.



Coordinates: @ 45°31'35'N 122°38'38'W

Kerns

Neighborhood

United States

Association<sub>®</sub>

Southeast Uplift

Kerns Neighborhood

0.83 sq mi (2.14 km<sup>2</sup>)

6,200/sq mi (2,400/km<sup>2</sup>)

557 households (19%)

1.75 persons

2358 households (81%)

Neighborhood Program®

Portland

Association

Coalition

• Total

Total

Density

households

Owner-occupied

· Ava. household

· Occupancy rate 94% occupied

Read Edit View history Search Wikipedia



Main page Contents Featured content Current events Random article Donate to Wikipedia Wikipedia store

Interaction

About Wikipedia Community portal Recent changes Contact page

Tools

What links here Related changes Upload file Special pages Permanent link Page information Wikidata item Cite this page

Print/export

Create a book Download as PDF Printable version

In other projects Wikimedia Commons



Add links

### Kerns, Portland, Oregon

From Wikipedia, the free encyclopedia

Kerns is a neighborhood in the inner Northeast and Southeast sections of Portland, Oregon. It borders the Lloyd District and Sullivan's Gulch on the north, Laurelhurst on the east, Buckman and Sunnyside on the south, and (across the Willamette River) Old Town Chinatown on the west



Parks in Kerns include Everett Community Garden (1988), Buckman Field (1920), and Oregon Park (1940). 28th Avenue's popular restaurant scene brings a great deal of business into the neighborhood. Tabla, Pambiche Cocina and Repostería Cubana and Navarre are three notable restaurants of many which operate on this street Screen Door, a restaurant which has been featured on the Food Channel and consistently has long waits for a table, is located on East Burnside and 23rd in the Kerns neighborhood, Sunshine Dairy, founded by Greek restaurateur John Karamanos in the mid-1930s, is located in the Kerns neighborhood on NE 21st Avenue and Oregon Streets.[2] Sunshine Dairy also runs its sales and marketing out of the Fire Alarm Dispatch (FAD) building, which, in 1928 was constructed solely for use as a communications headquarters at NE 21st and Pacific Avenue.[3]

Portland Public Schools include Benson Polytechnic High School and da Vinci Arts Middle School. Pacific Crest Community School also resides within the neighborhood.

#### References [edit]

- 1. A a b Demographics (2000)
- 2. ^ Paraskevas, Cornelia. "Greek Community in Oregon" ₽. The Oregon Encyclopedia. Retrieved 29 October 2015
- 3. ^ "Firefighting in Portland Through the Years "Cool Equipment for Hot Emergencies" '라. City of Portland website. Retrieved 13 November 2015.

#### External links [edit]

Guide to Kerns Neighborhood 
(PortlandNeighborhood.com)

#### HYPERLINKED

EURNSIDE



Walker's Paradise

V·T·E

**TRANSIT SCORE 99** 

Rider's Paradise



Biker's Paradise

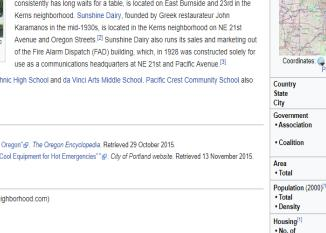


## **GUIDANCE WITH NO** ASKING PRICE

- Looking for a buyer with unique qualifications:
- Seller is willing to provide enough time in order for buyer to be satisfied with its due diligence.
- Seller is disclosing that this site has been and is currently being used as a dry cleaners.
- Seller will provide qualified buyers with all data that seller has in its control, pertaining to the condition of the property.
- A capstone type of development is likely the highest and best use.







Kerns, Portland, Oregon Neighborhoods of Portland, Orego



